

The City of Del Rio, under Texas Transportation Code Chapter 458, serves as a rural transit district for Val Verde County, and therefore receives state funding for rural transit services. Val Verde County is an entirely rural county. The City of Del Rio Transportation Program operates demand-response service for the general public throughout the county and fixed-route bus service within the city limits of Del Rio. In addition, the transportation program provides non-emergency medical transportation service to eligible Medicaid participants under contract with American Medical Response. This service is not limited to Val Verde County. Riders can schedule trips going to Eagle Pass, San Angelo, San Antonio, and Uvalde.

The Amtrak passenger rail line passes through Val Verde County. The Del Rio Regional Transportation Center is home to Amtrak and serves several taxi companies and local transportation.

The City of Del Rio Transportation Program is administrated by the City of Del Rio and is governed by the city council.



### **Rural Transit District**

- Service Area Population<sup>1</sup>: 48,730
- Service Area Land Area<sup>2</sup>: 3,145 sq. Miles
- Unlinked Passenger Trips<sup>3</sup>: 61,213
- Revenue Fleet<sup>3</sup>: 20 Vehicles

# **Service Information**



#### **Local Bus Service**

One fixed bus route available within the city limits of Del Rio.

# **One-Way Fare Structure:**

Base fare: \$2.50

Discounted farea: \$1.50

Free fareb

#### Fare Media:







# **ADA Paratransit Service**

The City of Del Rio uses the demandresponse service to meet ADA requirements, therefore does not operate separate ADA complementary paratransit.

#### Notes:

- <sup>a</sup> People with disabilities and seniors (55+).
- b Children (under 3)



# 🚛 Demand-Response Service

For the general public, service is available throughout the Val Verde County.

For the eligible participants of Medical Transportation Program, out-of-town trips are available to San Antonio, San Angelo, Eagle Pass, and Uvalde on a ridership basis.

Reservation must be made at least a day in advance before 3:00 p.m.

# **One-Way Fare Structure:**

In town:

*Base fare: \$2.50* Discounted fare<sup>a</sup>: \$1.50 *Free fare*<sup>b</sup>

Out of town:

To San Antonio: \$15.00 To San Angelo: \$15.00 To Eagle Pass: \$10.00 To Uvalde: \$10.00

#### Fare Media:





# Operating Time (Excluding Holidays)

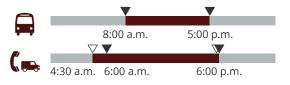


# **Operating Days by Mode**





# **Operating Hours by Mode**

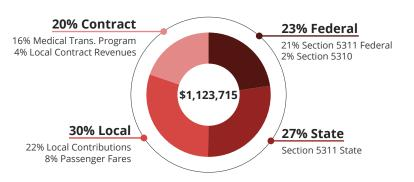




# FY 2014 Financial Status<sup>3</sup>

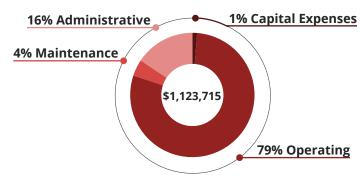


# **Revenues in Fiscal Year 2014**





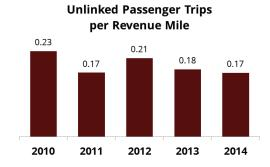
# **Expenditures in Fiscal Year 2014**

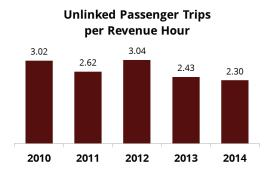


# FY 2010-2014 Performance Measures<sup>3</sup>



# Productivity in the Past 5 Years







# **Efficiency in the Past 5 Years**

Operating Cost
per Revenue Mile

\$2.76

\$2.14

\$2.14

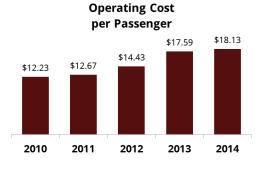
\$2.14

\$2.14

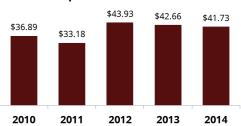
\$2.14

\$2.14

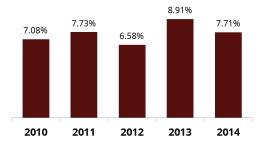
\$2.14



# Operating Cost per Revenue Hour







# **Projects in 2015–2018**

| Implementation Year |                  | Project Name | Funding Source<br>(Amount) |
|---------------------|------------------|--------------|----------------------------|
| 2015–2018           | Transit Facility |              | Section 5339 Fund          |
|                     |                  |              | (To Be Determined)         |

### **Data Sources:**

<sup>1</sup>U.S. Census Bureau, American Community Survey 2009–2013 5-Year Estimates.

<sup>2</sup>U.S. Census Bureau, 2013 TIGER/Line Shapefiles: Places.

<sup>3</sup>Texas Department of Transportation, Public Transportation Division PTN-128 Fiscal Year 2011–2014 Data.

<sup>4</sup>City of Del Rio.

# Last Updated:

February 2016



